

AI-POWERED EARTHQUAKE RISK MANAGEMENT SOLUTIONS

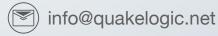
STRUCTURAL HEALTH MONITORING

FOR

GALENA BRIDGE | NEVADA DOT







Cutting-Edge Technology

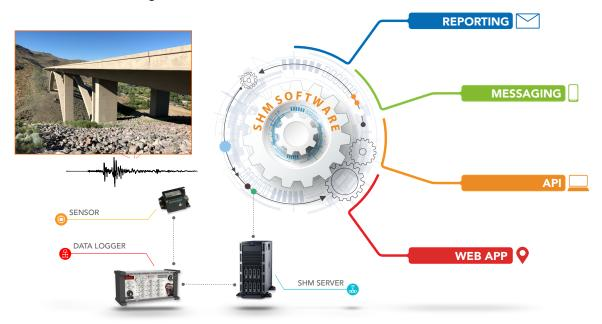
QUAKELOGIC's intelligent technology platform, including Earthquake Early Warning system, is the most sophisticated SHM solution available in its field today. Our platform protects infrastructure, buildings and businesses from the impacts of structural compromise while safeguarding human life, the environment and investor interests.

Cutting-edge technology provides critical real-time information on structural performance. Artificial Intelligence is used to trigger immediate response actions such as road closures and equipment shut-down and send rapid response notifications to decision-makers to prioritize response options based on detailed structural analyses.

Integrated Platform

The QUAKELOGIC integrated SHM platform is a network of hardware and software components that continuously monitors and reports on the health of the structure.

Sensors and data logging devices positioned on the structure are connected to state-of-the-art QUAKELOGIC SHM monitoring software on the on-site SHM servers. This software continuously monitors the integrity of the structure and sends real-time event data to the cloud-based web-application in the form of a customizable management dashboard.



Notifications supported by comprehensive reports are sent within minutes of an event, allowing decision-makers to coordinate emergency responses, prioritize inspections and plan appropriate recovery actions based on accurate, detailed information.

QUAKELOGIC's SHM solution is the only product on the market that uses a cloud-based, AI-powered technology platform to trigger automated intelligent actions, notifications and structural assessments based on real-time sensor data.

QUAKEDASH Intuitive Dashboard

Real-time information about the health of the structure is displayed in the form of a well-designed management dashboard. The mobile-friendly dashboard is intuitive to use and provides drill-down functionality from the initial single-screen overview through increasingly detailed levels of data and information as needed.

The dashboard works seamlessly with QUAKELOGIC's SHM computational platform to organize, store and display current SHM data and reports. Password security is provided to avoid unauthorized access to information.



QUAKELOGIC's dashboard includes advanced features such as sensor display, a map of most recent earthquakes around the globe, fault maps, and much more. The dashboard also provides an asset management layout showing all relevant structural, geotechnical, seismic hazard and other information about the monitored structure.

GALENA BRIDGE SHM SYSTEM

The Nevada Department of Transportation (DOT) has funded the QUAKELOGIC, University of Nevada Las Vegas and Georgia Institute of Technology to implement a permanent SHM system for the world's largest concrete cathedral-arch bridge (Galena Bridge) near Reno, Nevada to monitor the bridge's response in real-time to routine traffic, environmental conditions and seismic activity.



The bridge's unique SHM system consists of 45 high-end sensors including accelerometers, potentiometers, tilt meters and weather stations connected to two 24-bit IP-based digitizers. The superstructure's instrumentation system is complimented with an abutment seismic station housing a triaxial accelerometer and a digitizer. These sensor systems work seamlessly with the QUAKELOGIC's real-time SHM platform. This platform sends immediate notifications to Nevada DOT about structural performance after earthquakes.

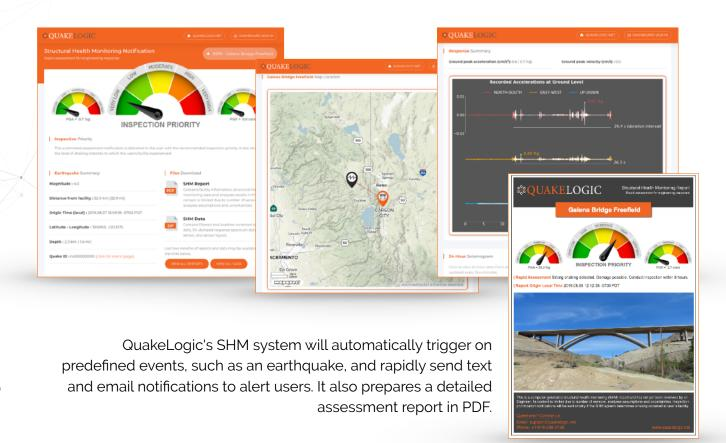


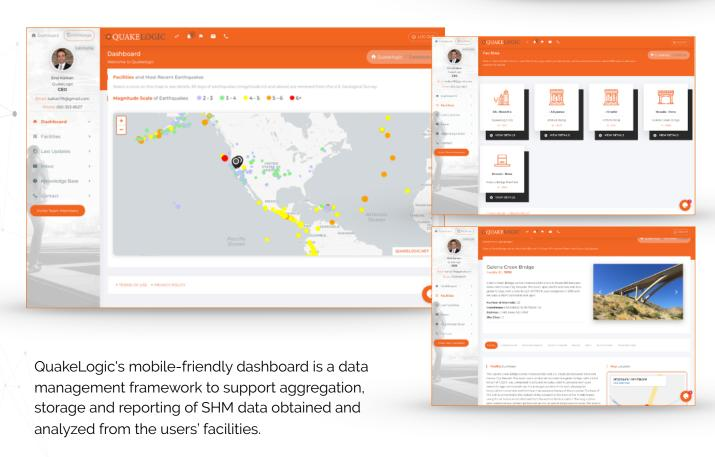
QUAKELOGIC's watchdog system, QUAKEDOG, continuously monitors the entire SHM system platform, including applications, system services, operating systems, network infrastructure and protocols, system metrics and security.



"By working with QuakeLogic, we're finally able to have an accurate realtime earthquake monitoring of our largest bridge for rapid disaster response"

Troy Martin, P.E. Nevada Department of Transportation







- Spectrograms
- Frequency response analysis
- Coherence, cross-spectrum phase and cross-correlation
- Fourier amplitude spectra
- Power spectral density
- P-phase picking
- Polarization
- Intensity measures:
 - PGA and PGV, Arias intensity, CAV
 - RMS acceleration, duration interval
 - Cumulative Arias intensity
- Custom fragility function integration
- USGS-PRISM processing (COSMOS




Proper monitoring, surveillance and maintenance can provide early detection and intervention—Emergency Response

QUAKELOGIC

AI-POWERED EARTHQUAKE RISK MANAGEMENT SOLUTIONS









SERVING 24/7 AROUND THE GLOBE

USA | California
Bulgaria | Sofia
China | Beijing
Greece | Athens
Italy | Sarzana
Mexico | Mexico City

Philippines | Manila
Puerto Rico | San Juan
Sri Lanka | Colombo
Thailand | Pathum Thani
Turkey | Istanbul, Ankara
UK | Glasgow

